

ROLLING HILLS RANCH #36

An unrestricted recreational paradise for outdoor enthusiasts located near Lake Sam Rayburn in San Augustine County, Texas.



11.95 Acres Pineland, San Augustine County, Texas

Price: \$105,000

F &W Forestry | 1204 Sam Houston Ave. Suite 8 Huntsville, TX 77340 Contact: Chris Bartley | cwbartley@fwforestry.com | C: 936-662-2444

LOCATION

Rolling Hills Ranches, located in Deep East Texas, offers unrestricted recreational potential for outdoor enthusiasts. The Ayish Bayou boat ramp on Lake Sam Rayburn is only two miles away, providing access to one of the best fishing lakes in the country.

The peaceful town of Pineland, Texas, is only five miles away and offers all the necessities for your weekend camping excursion or weekly grocery run. Jasper, Texas, located 25 miles south, provides shopping opportunities of all kinds, from large department stores to small boutiques.

ACCESS

Rolling Hills Ranch #36 has approximately 650 feet of road frontage along Hwy 83, offering an easy commute from any direction.

SITE DESCRIPTION

Rolling Hills Ranch #36 offers a mixture of natural hardwoods and planted loblolly pine, making it an excellent location for hunting or observing wildlife. There is a small creek meandering through the property, and a cleared campsite towards the back providing a quiet, secluded setting for your outdoor adventure.

The property boundaries are mulched for easy identification in the field. The buyer shall do their own due diligence for all specifics.



Mulched boundary lines marked with stakes.



The corner of Hwy 83 towards Pineland and FM 1751 towards San Augustine.



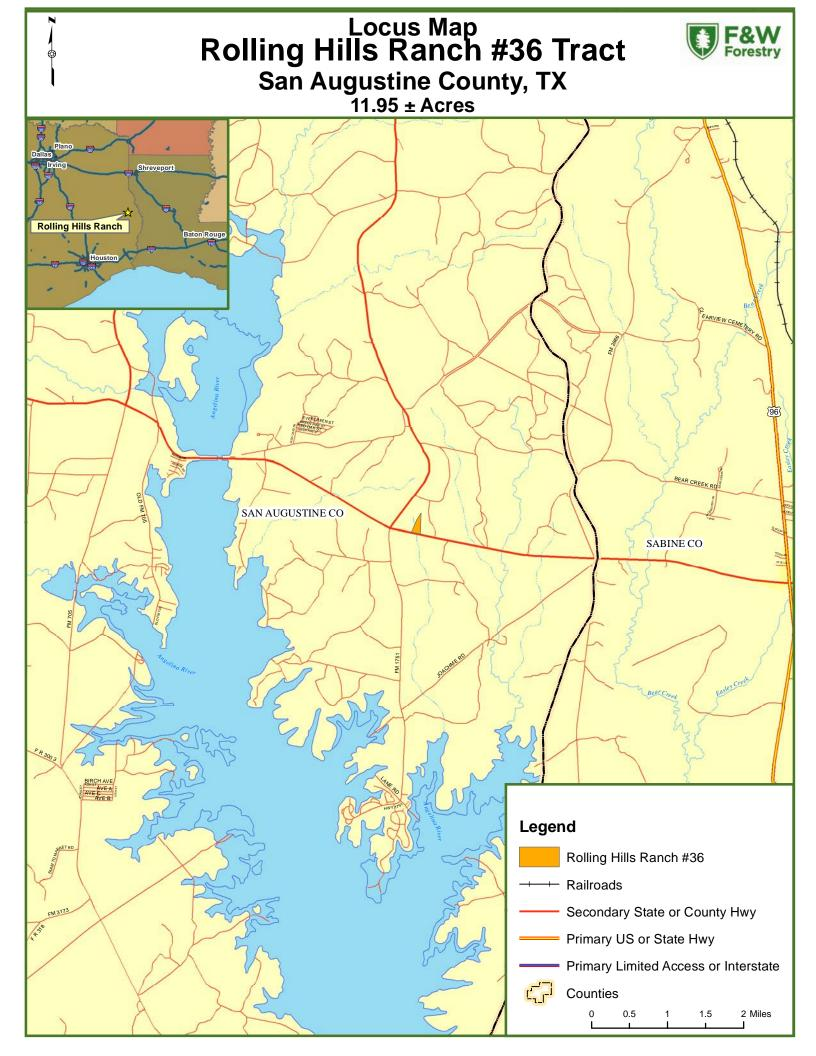
Frontage along Hwy 83.

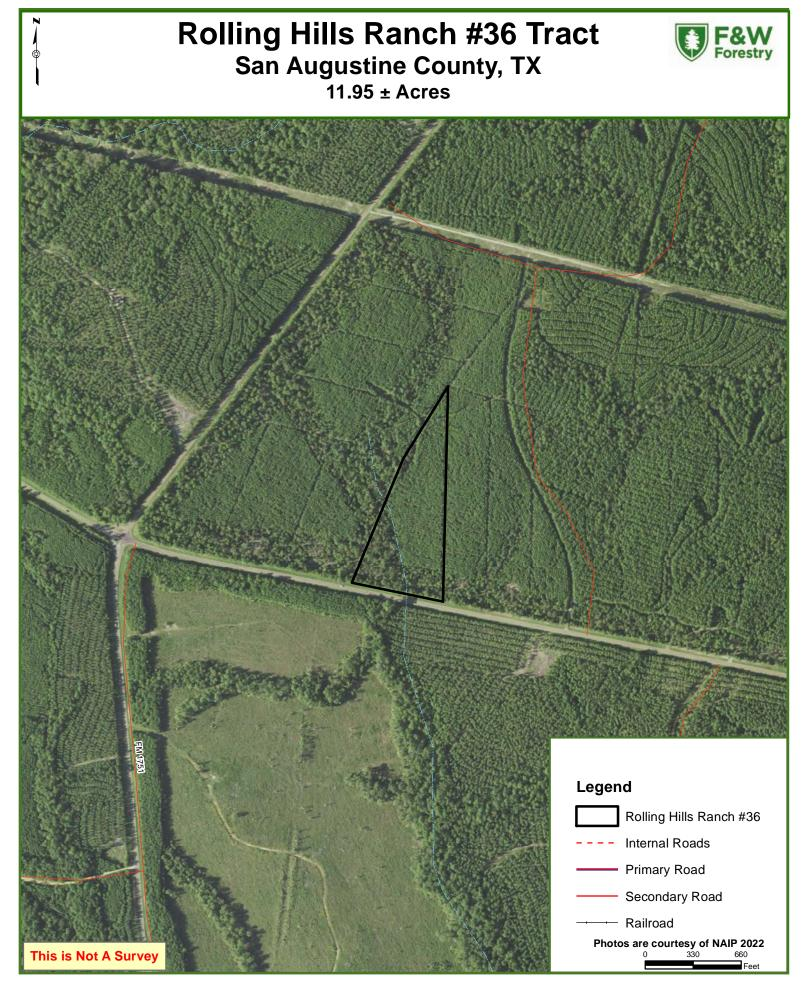


Meandering creek provides water for wildlife and picturesque setting for viewing.


Fountains Land is the exclusive broker representing the seller's interest in the marketing, negotiating and sale of this property. Fountains has an ethical and legal obligation to show honesty and fairness to the buyer. The buyer may retain brokers to represent their interests. All measurements are given as a guide, and no liability can be accepted for any errors arising therefrom. No responsibility is taken for any other error, omission, or misstatement in these particulars, nor do they constitute an offer or a contract. We do not make or give, whether in these particulars, during negotiations or otherwise, any representation or warranty in relation to the property.



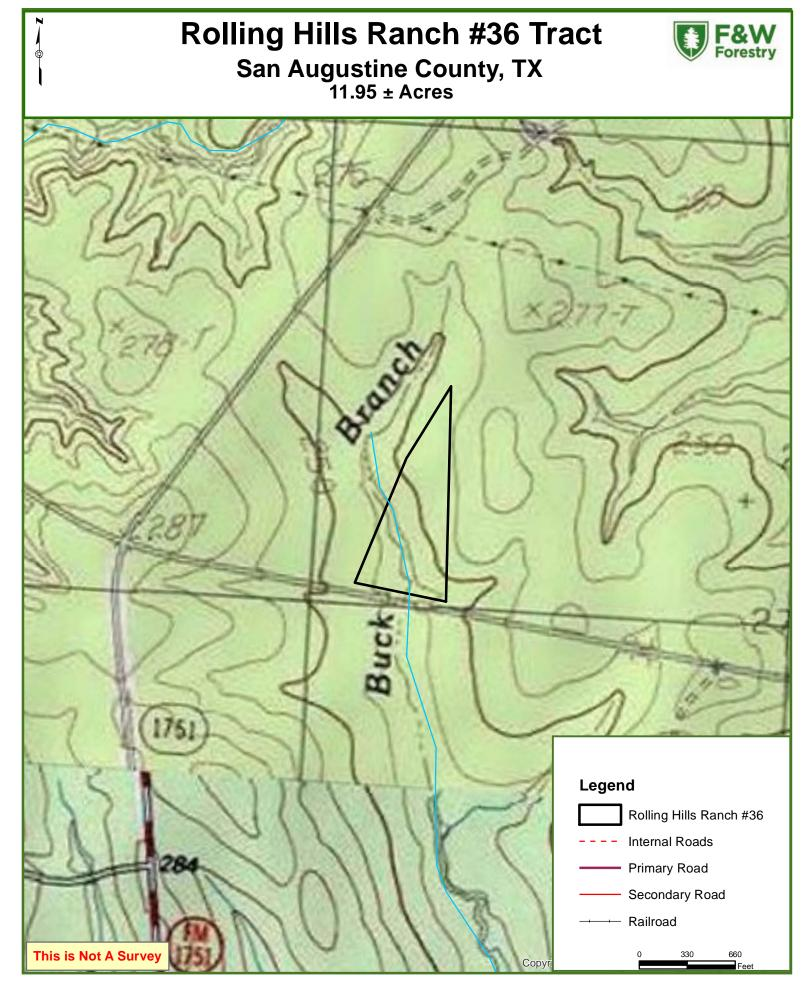




This map was produced from information supplied by the seller and the use of aerial photography. The boundary lines portrayed on this map are approximate and could be different than the actual location of the boundaries found in the field.



This map was produced from information supplied by the seller and the use of aerial photography. The boundary lines portrayed on this map are approximate and could be different than the actual location of the boundaries found in the field.



This map was produced from information supplied by the seller and the use of aerial photography. The boundary lines portrayed on this map are approximate and could be different than the actual location of the boundaries found in the field.